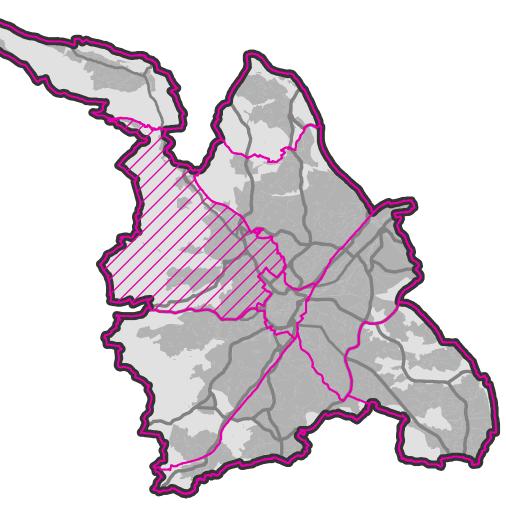
The Sheffield Plan

Publication (Pre-Submission) Draft Changes post Public Consultation

> Policies Map July 2023

North West Sheffield Sub Area



Site Allocations

High Rocher Farm

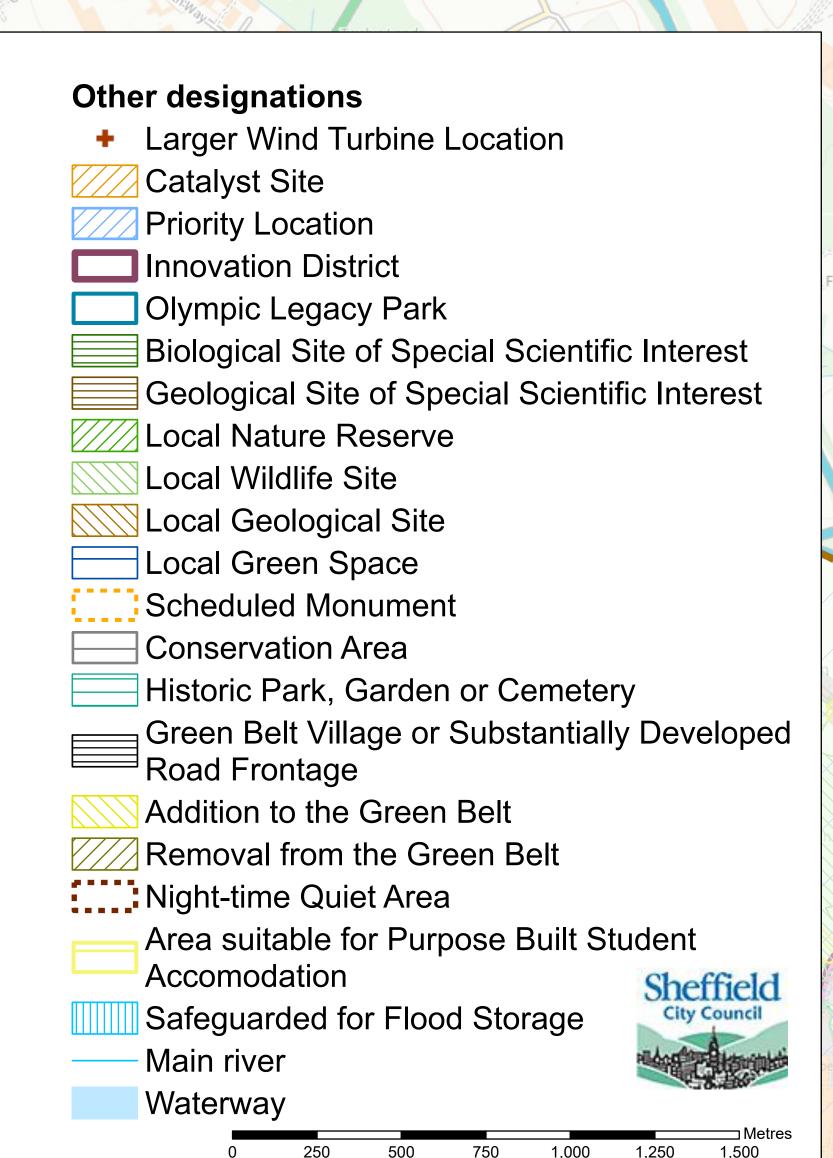
- Strategic Housing Site Housing Site Strategic Employment Site Employment Site Strategic Mixed Use Site Mixed Use Site Strategic Leisure and Recreation Site Open Space Site Routes
 - Strategic Road Network
 - Strategic Route for Heavy Goods Vehicles
 - Strategic Road
- Safeguarded Route for the Innovation Corridor
- Cycle route (existing)
- Connecting Sheffield
- Mass Transit Corridor
- Gateway Route
- Supertram stop \bigcirc
- Supertram route

Policy Zones

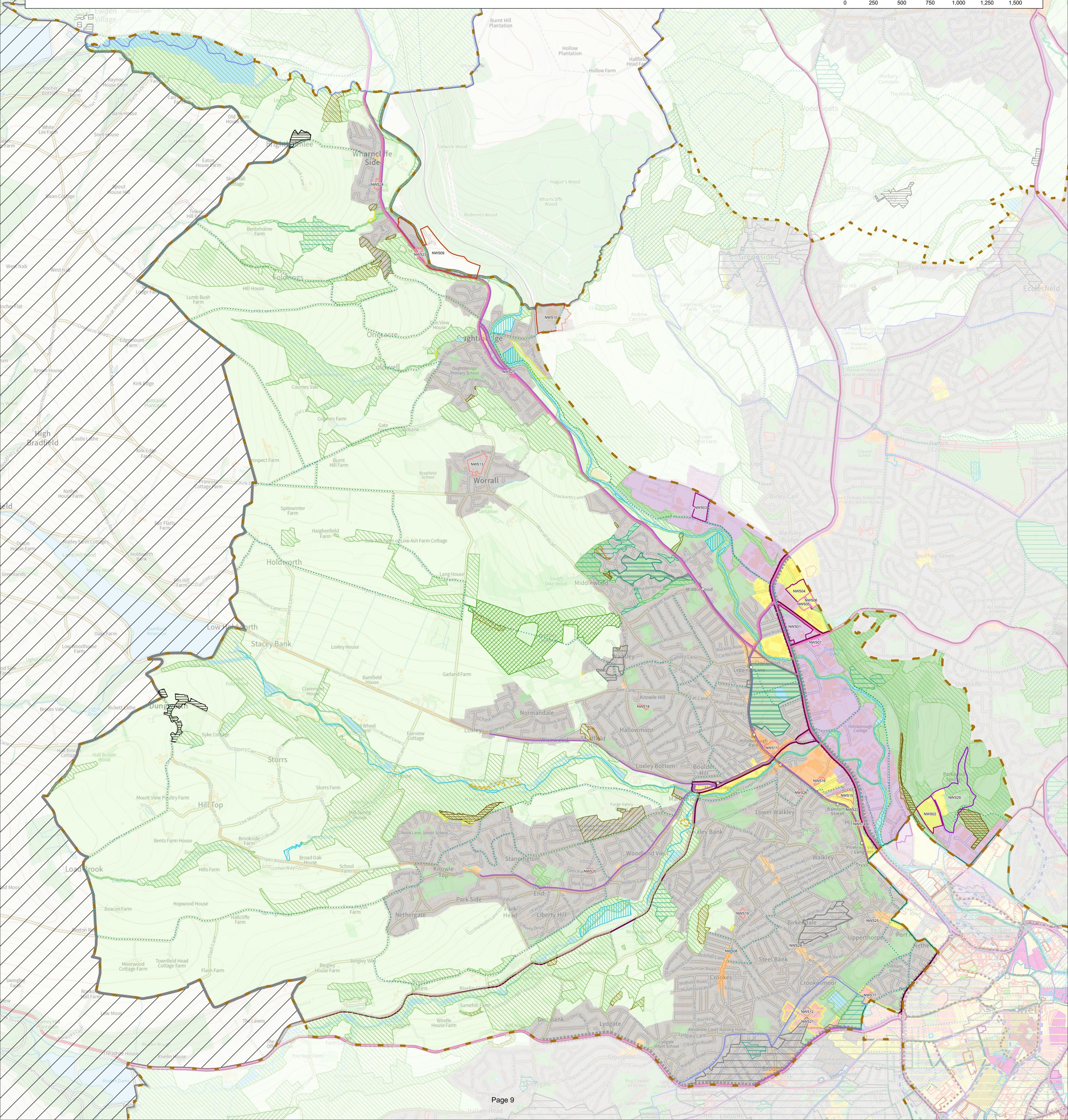
City Centre Office Zone General Employment Zone Industrial Zone Residential Zone City Centre Primary Shopping Area District Centre Local Centre Central Area Flexible Use Zone Flexible Use Zone (Outside the Central Area) Cultural Zone University/College Zone Hospital Zone Urban Green Space Zone Green Belt

Westwood

- **Boundaries**
- Central Area Neighbourhood
- City Centre
- Sub Area
- Designated Neighbourhood Plan Area
- Peak District National Park
- Sheffield Local Planning Authority



© Crown copyright and database rights 2023 OS licence number 100018816. You are permitted to use this data solely to enable you to respond to, or interact with, the organisation that provided you with the data. You are not permitted to copy, sub-licence, distribute or sell any of this data to third parties in any form.



This page is intentionally left blank